



68 Redhoods Way West, Letchworth Garden City, SG6 4DD



Map area bounded by: 521117,232802 521207,232892. Produced on 16 November 2022 from the OS National Geographic Database. Reproduction in whole or part is prohibited without the prior permission of Ordnance Survey. © Crown copyright 2022. Supplied by UKPlanningMaps.com a licensed OS partner (100054135). Unique plan reference: b90c/uk/875772/1182693

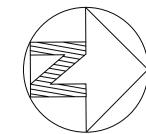


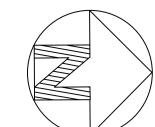


68 Redhoods Way West, Letchworth Garden City, SG6 4DD



Map area bounded by: 521062,232747 521262,232947. Produced on 16 November 2022 from the OS National Geographic Database. Reproduction in whole or part is prohibited without the prior permission of Ordnance Survey. © Crown copyright 2022. Supplied by UKPlanningMaps.com a licensed OS partner (100054135). Unique plan reference: p4b/uk/875772/1182696





Notes: All dimessions to be checked on site

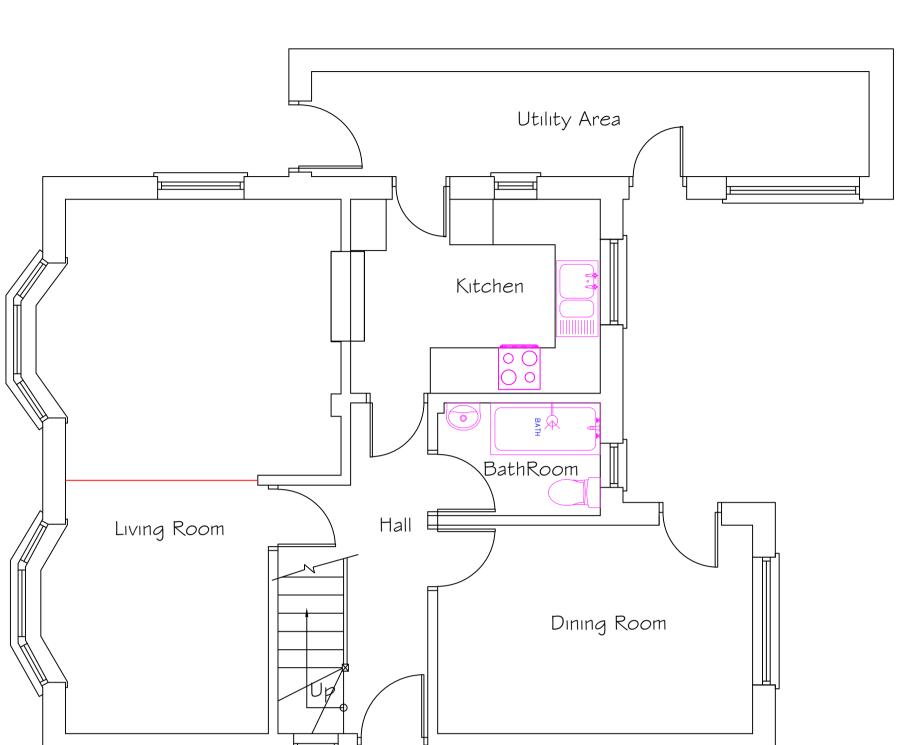
by the contractor prior to setting out or fabrication of components.

The contractor is not to scale dimensions off the drawing.

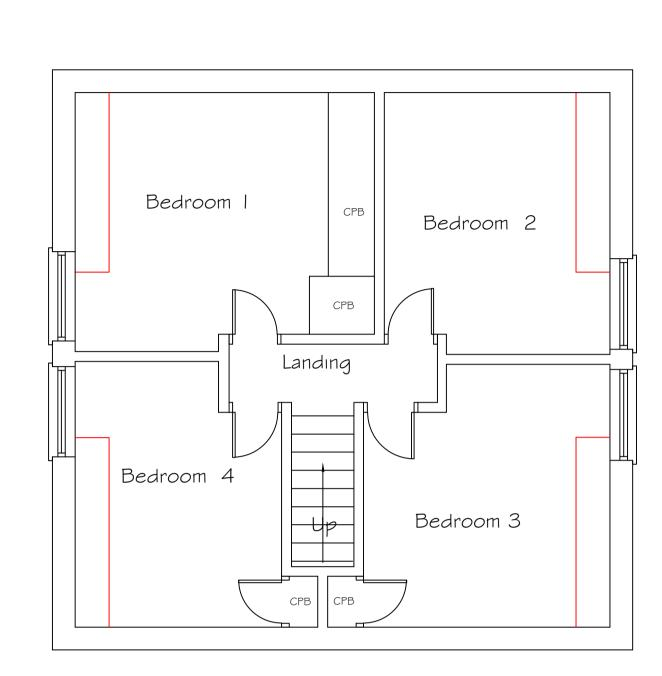
The drawing shall not be reproduced without written authority.

Revisions:

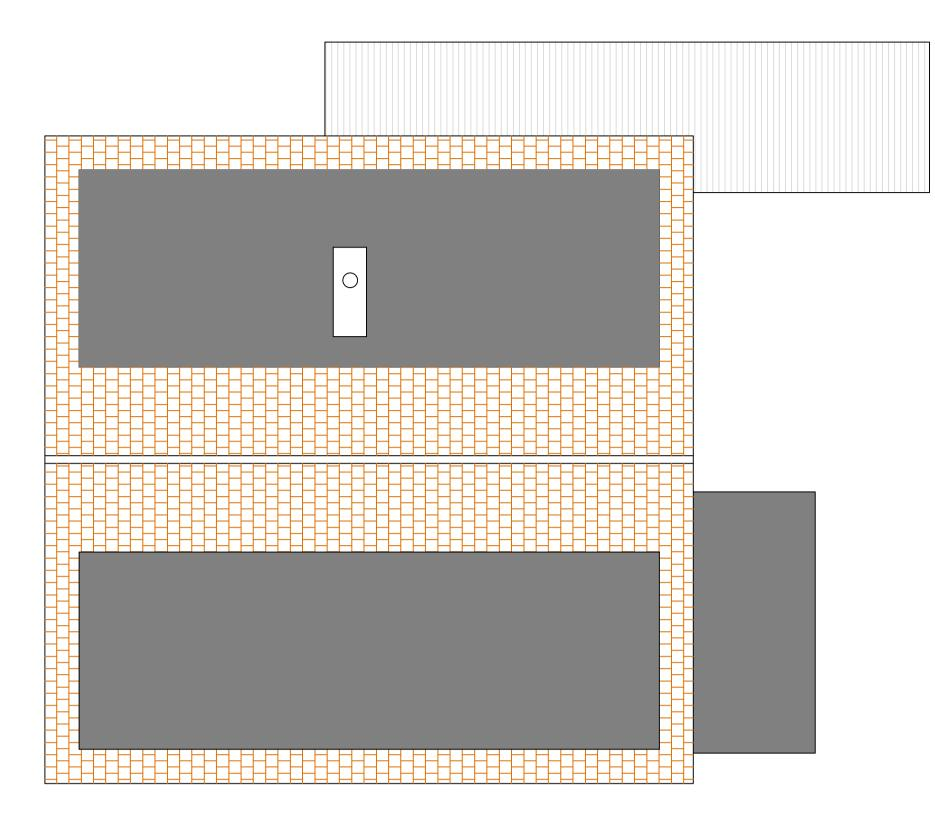
Date By No. Amendments



Existing Ground Floor

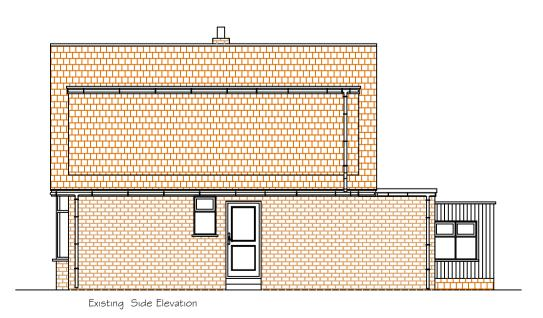


Existing First Floor

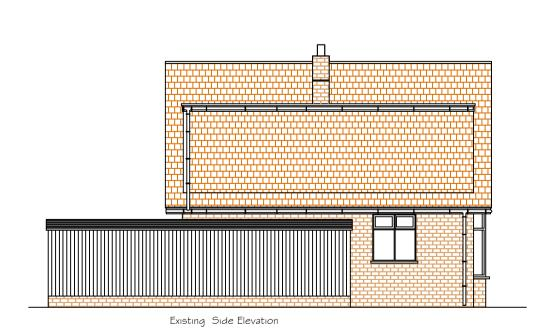


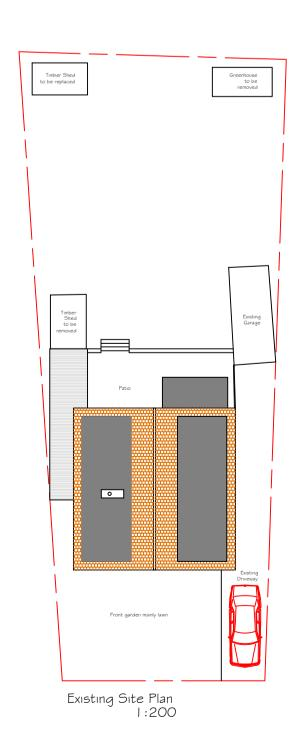
Existing Roof Plan










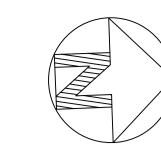




Project: 68 Redhoods Way West Letchworth Garden City SG6 4DD

Drawing:
Existing Plans and Elevations

Scale: 1:50 Plans Date: 1:100 Elevations 19/11/2022 Drg. No.01 Rev:





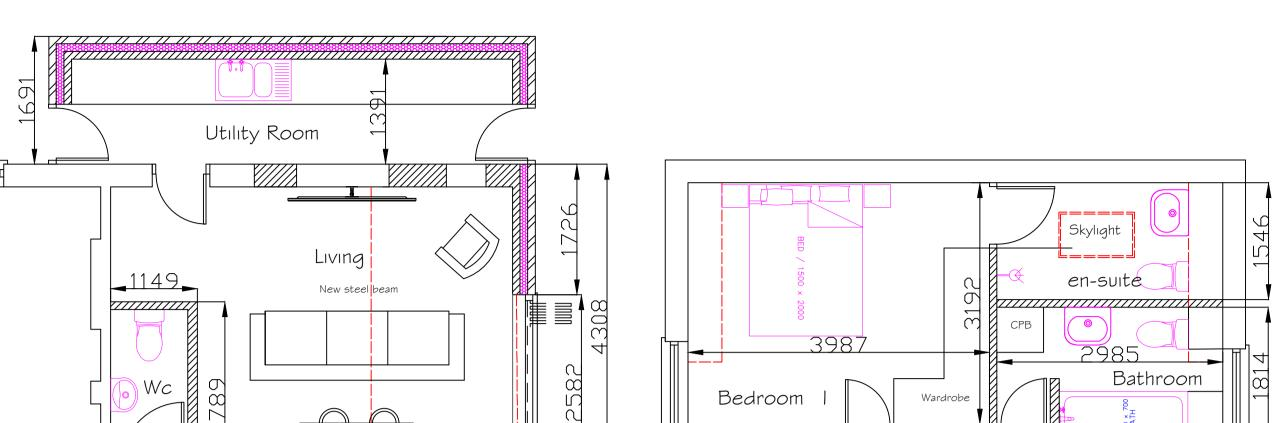
All dimessions to be checked on site by the contractor prior to setting out or fabrication of components.

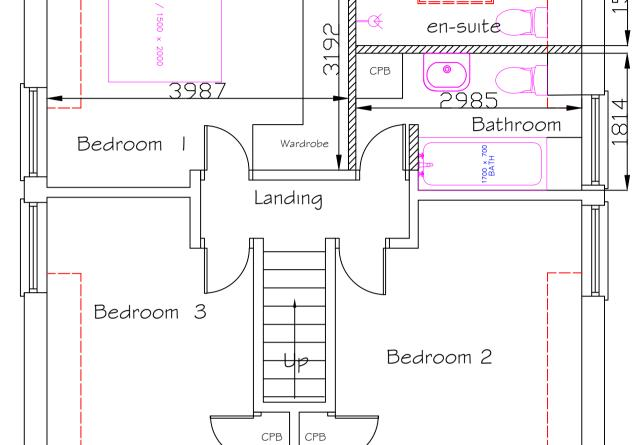
The contractor is not to scale dimensions off the drawing.

The drawing shall not be reproduced without written authority.

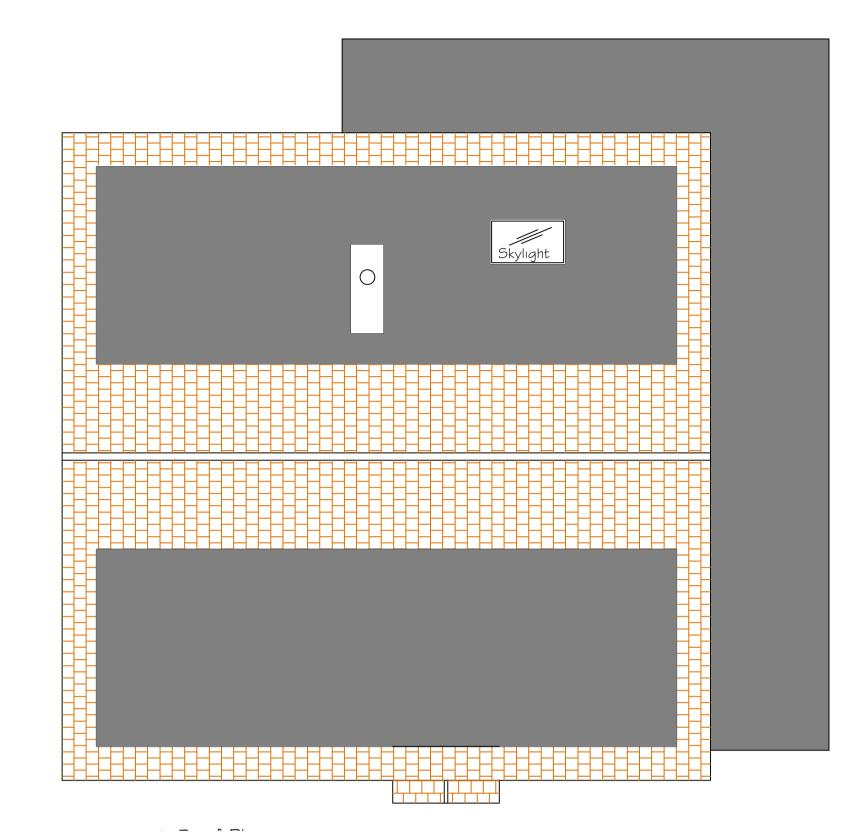
Revisions:

No. Amendments Date By





Proposed First Floor





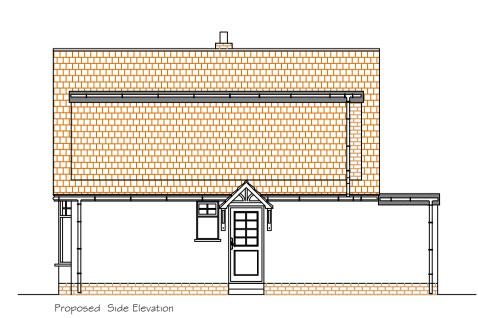
Kitchen/Dining

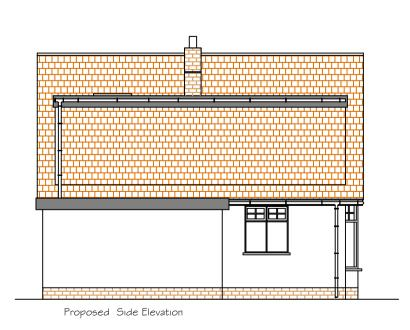
Existing steel beam

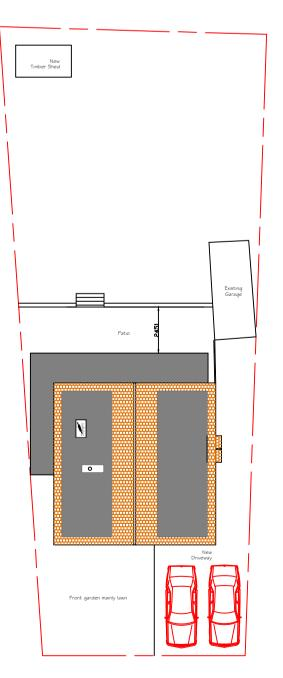
Living Room

Proposed Ground Floor










Proposed Site Plan I :200



Project:

68 Redhoods Way West Letchworth Garden City SG6 4DD

Drawing:

Proposed Plans and Elevations

Scale: 1:50 Plans 1:100 Elevations	Date: 21/11/2022
Drg. No. 02	Rev: